

Fanwood Station Area Strategic Plan

July 2021



Making Great Communities Happen





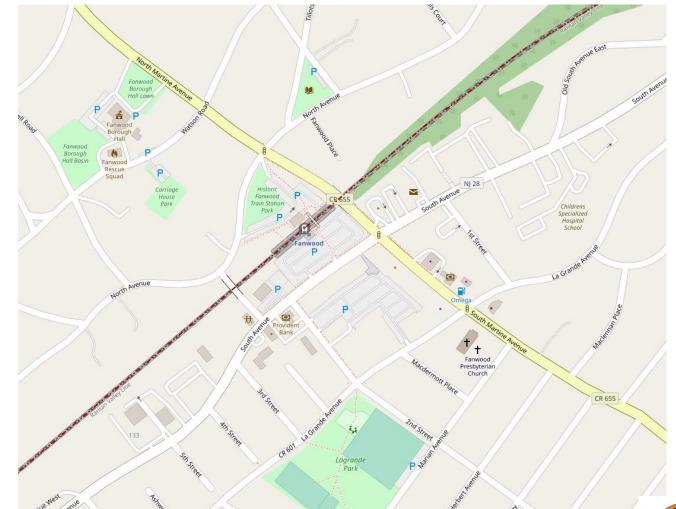
Project Summary

- Introduction
- Existing Conditions Review
- Public Survey
- Recommendations



Introduction

- Goals
 - Improve Pedestrian Connections
 - Improve Facility Designs
 - Connect Cultural, Retail, and Commercial Uses
- Consider Immediate Station Area and Surrounding Blocks
- Team of volunteer planning professionals from the American Planning Association New Jersey Chapter (APA-NJ)
- Support from North Jersey Transportation Planning Authority (NJTPA)





Existing Conditions



Many Planning Efforts in Last 20+Years



Increased Development in Station Area



Renovation of Library

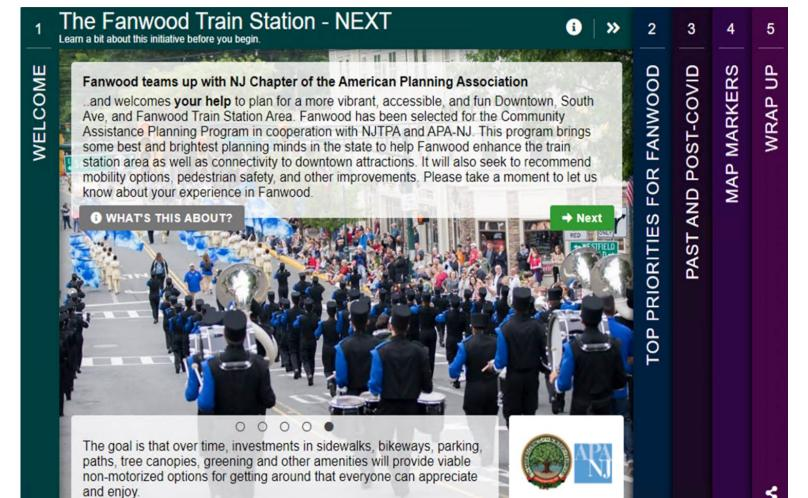


South Avenue Improvements



Public Survey

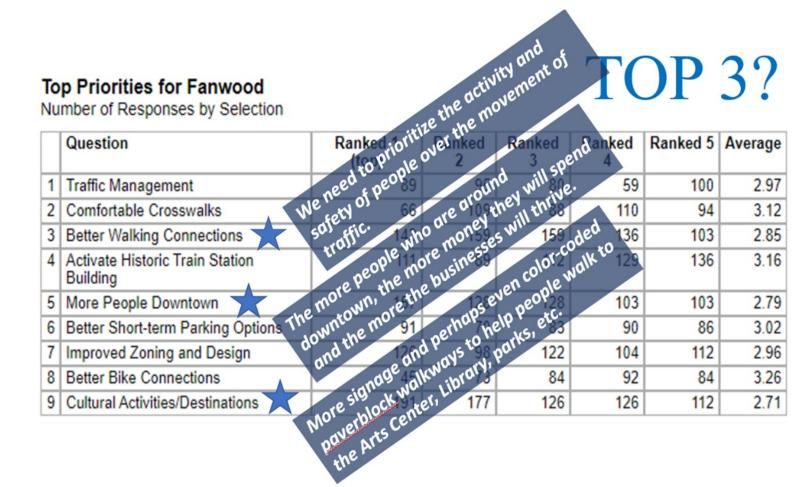
- Conducted February 26 April 12, 2021
- 4 Questions
 - Change <u>what</u>?
 - How do you use the station area?
 - Change <u>where</u>, exactly? (map it)
 - About you (asked this last)
- Over 1,000+ Fanwood and nearby residents participated





Change What?

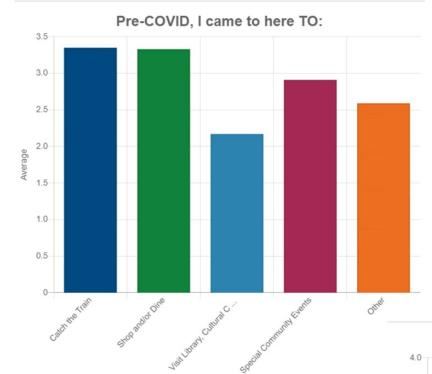
- Respondents asked to rank priorities for Station Area
- Top Three
 - Better Walking Connections
 - More People Downtown
 - Cultural Activities/Destinations

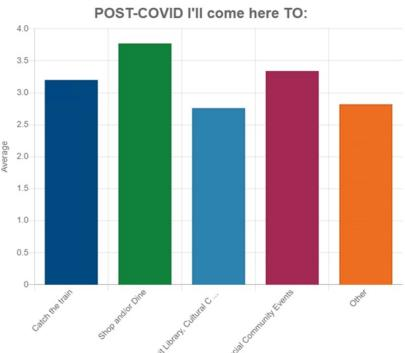




How do you use the Station Area?

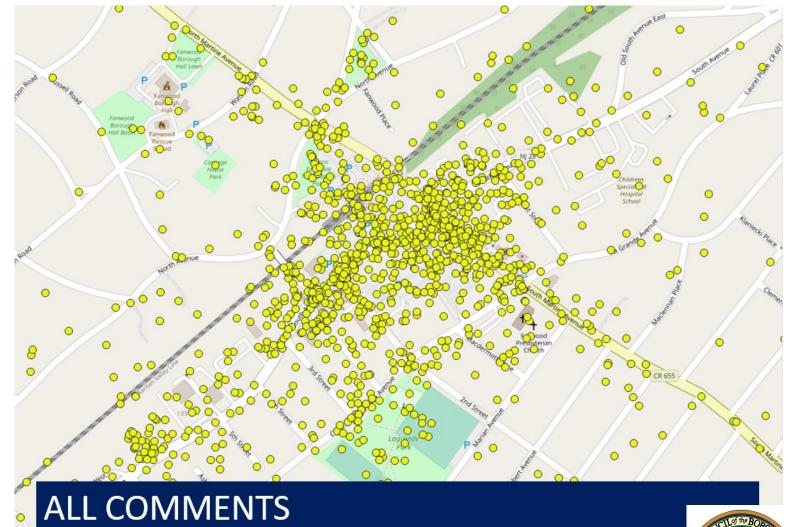
- Station Area usage expected to remain fairly consistent
 - Slightly less train utilization expected post COVID





Change Where?

- Respondents asked to map and comment on locations ideal for change
- Comments Grouped by Topic:
 - Ideas
 - Places
 - Safety
 - Walking
- Over 1,500 individual comments and locations mapped in survey





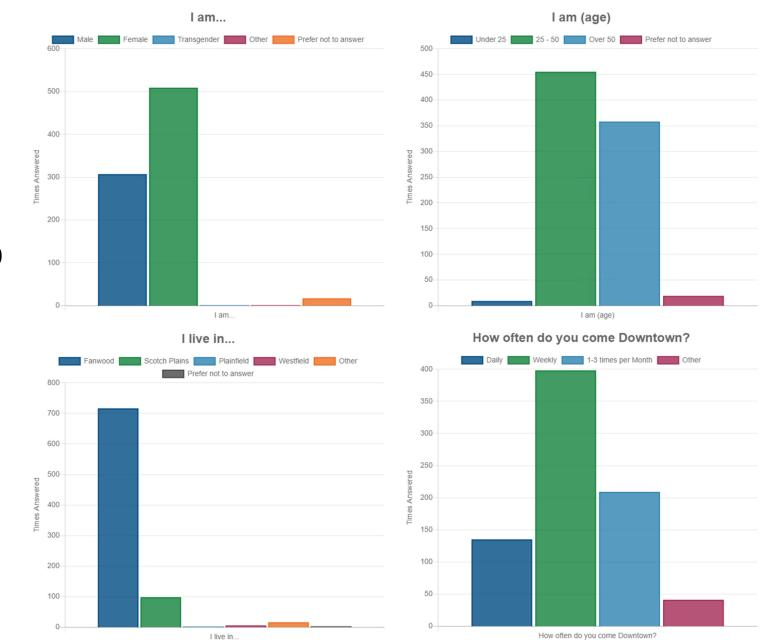






About You

- Respondents were:
 - Over 60% women
 - Over 50% between 25 and 50
 - Overwhelmingly Fanwood residents
 - Mostly come to Station Area weekly



- Revise Historic Designations of Train Station, South Parking Area, & Martine Avenue Bridge
 - Current historic designations are excessive for station area and revisions would allow for future flexibility
- Increase Programming at Historic Train Station
 - Increase programming partners
 - Add seating and purpose to area surrounding historic train station
 - Provide creative placemaking elements at the historic train station





- Update Fanwood Complete Streets policy
 - Connect update to upcoming Master Plan
 - Add Vision Zero policy with update
- Consider Ciclovia and Open Streets events
 - Draw interest in non-auto movement around Station Area
- Improve wayfinding for locations in and around the Station Area
 - Consider opportunities to use technology





- Develop Safe Pedestrian Crossings of South Avenue
 - Ideally at 2nd Street or Sheelen's Crossing
 - Additional crossings needed between Sheelen's Crossing and Terrill Road
 - Utilize comments from survey as support to push NJDOT
 - Pedestrian crossings should be based on Complete Streets and Vision Zero standards
- Improve pedestrian safety and environment on Sheelen's Crossing & Martine Avenue bridges



CROSSING COMMENTS



- Further consider transfer of South Avenue from NJDOT to Borough
 - Better local control of roadway
- Consider ways to improve corridor connectivity between Fanwood & adjoining communities
 - Encourage non-auto connectivity
- Explore use of street murals, medallions, and other items to "brand" Fanwood



Branding mural example from Ocean City, NJ



- Further study of improvements to Train Station area such as:
 - Relocate museum in historic train station to library
 - Explore partners for re-use of historic train station building
 - Consider replacement of south side train station building with coordinated redevelopment of south side parking area
 - Improve pedestrian connectivity across railroad trains at station





Questions/Comments?



